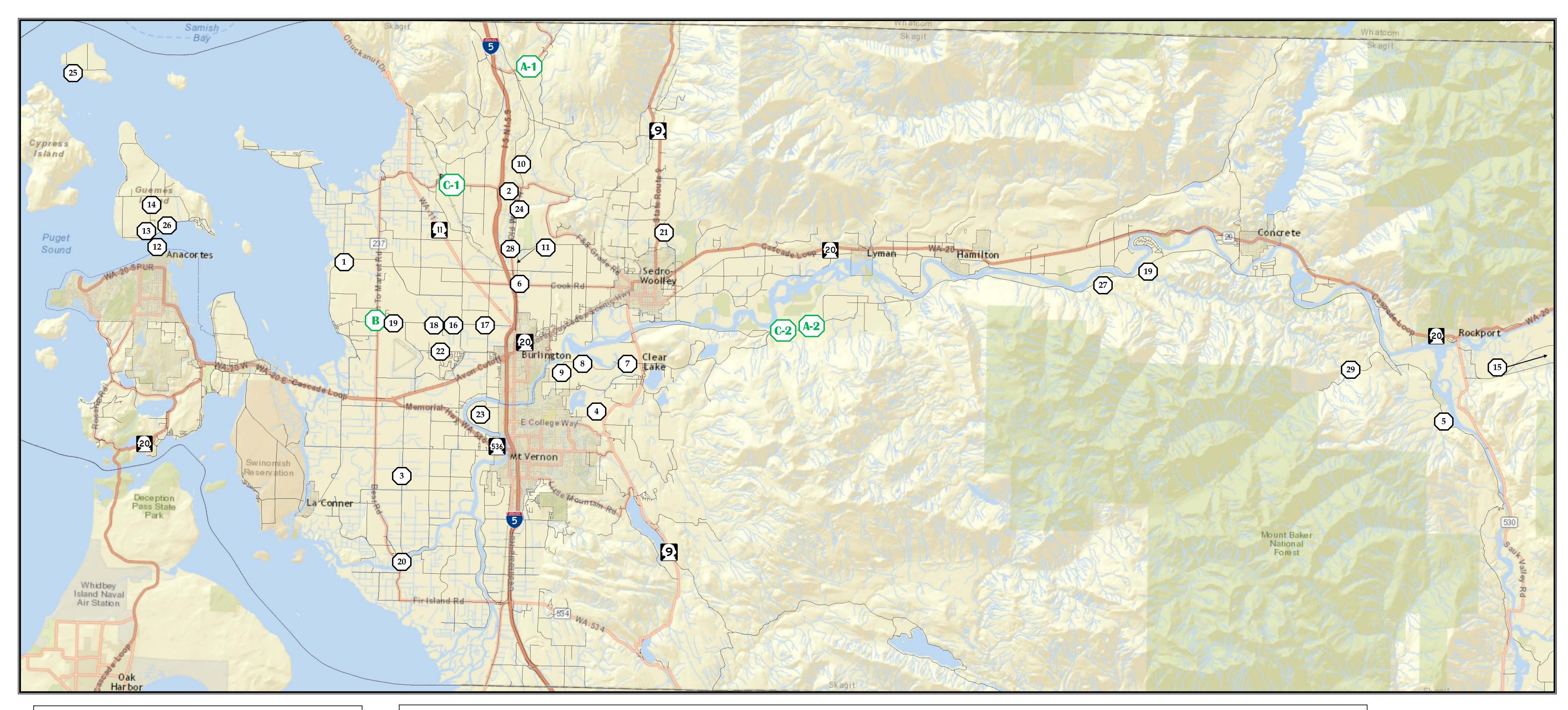
# 2018-2023 TRANSPORTATION IMPROVEMENT PROGRAM



# PROJECTS ADDED TO THE TIPMAP I.D.PROJECT NAMEA-1, A-2Active Warning SignsBFarm to Market / Josh Wilson Intersection ImprovementsC-1, C-2Guardrail (Installation and Upgrades)

# <u>MAP I.D.</u>

1

2

3

4

5

6

7

8

Q

10

11

12

13

Bay View-Edison Joe Lea Bow Hill Road Reconstruct Bradshaw Road Rehabilit Centennial Trail (Big Rock Concrete Sauk Valley Roa Cook Road Reconstruction Francis Road Section 1, r Francis Road Section 3, r Francis Road Section 4, r Friday Creek Bridge (Old Green Road Rehabilitation Guemes Ferry Boat Replaced

PROJECT NAME	<u>MAP I.D.</u>	PROJECT NAME	<u>MAP I.D.</u>	
eary Slough Bridge (Deck Overlay)	14	Guemes Ferry Trail	27	South
ruction	15	Illabot Creek Alluvial Fan Restoration	28	Thoma
ilitation	16	Josh Wilson Road Phase 1	29	Upper
ock to Clear Lake)	17	Josh Wilson Road Phase 2		Skagit
Road (Milepost 13.0)	18	Josh Wilson Road Phase 3		HMA (
tion (Intersection I-5 Ramps to Green Road)	19	Josh Wilson Road Phase 4		Emerg
, milepost 5.05 to 5.66	20	North Fork Skagit Bridge Replacement (#40037)		Fish P
, milepost 2.75 to 3.75	21	North Fruitdale / Kalloch Road Arterial Improvements		Non-M
, milepost 1.48 to 2.75	22	Peterson Road		Safety
ld Hwy 99 N)	23	River Bend Road Improvements		Schoo
tion	24	Samish River Bridge Repair (Old Highway 99 N)		Slope
placement or Overhaul/Modifications	25	Sinclair Island Marine Access (# 40160)		
Lot Improvements (Guemes Island)	26	South Shore Road (Guemes Island)		

**PROJECTS ON THE TIP** 

# PROJECT NAME

- th Skagit Highway (Fish Habitat Improvements, Mill Creek Area)
- mas Creek Bridge (Old Hwy 99 N)
- er Finney Creek Bridge (Strengthening)
- git River Bridge Modification & Interstate Highway Protection Project
- A (Hot Mix Asphalt) Overlay Project
- ergent Projects at Various Locations
- Passage Emergent Projects
- -Motorized Emergent Projects
- ety Improvement Emergent Projects
- ool Safety Emergent Projects
- be Stabilization Emergent Projects



### 2018-2023 SIX-YEAR TRANSPORTATION IMPROVEMENT PROGRAM

# THESE NEW PROJECTS ARE BEING CONSIDERED FOR INCLUSION ON THE 2018-2023 SIX-YEAR TRANSPORTATION IMPROVEMENT PROGRAM

#### **Active Warning Signs**

This project will install active warning signs for icy road conditions on Alger Cain Lake Road and South Skagit Highway, where there are a high number of crashes that can be contributed to ice on roadway.

(Pg 1)

#### Farm to Market / Josh Wilson Intersection Improvements

This project will be seeking Highway Safety Improvement Program (HSIP) funding to make safety improvements at the intersection of Farm to Market Road and Josh Wilson Road.

(Pg 9)

#### **Guardrail (Installation and Upgrades)**

This project will install and/or upgrade guardrail at locations on Bow Hill Road and South Skagit Highway to protect vehicles from run off the road crashes.

(Pg 16)

# THESE PROJECTS ARE ANTICIPATED TO REMAIN ON THE 2018-2023 TRANSPORTATION IMPROVEMENT PROGRAM

#### **Bay View Edison Joe Leary Slough Bridge**

This project will be seeking funding through the Federal Highways Bridge Program to replace/repair the bridge deck and make minor repairs to the bridge. Currently the majority of the bridge deck is in condition state 2 (patched) or condition state 3 (loss of material or delaminating). (Pg 2)

#### **Bow Hill Road Reconstruction**

The County received \$2.3 Million from the Rural Arterial Program (RAP) funding from the State County Road Administration Board. We are at 95% design for this project and will be at 100% when the bank stabilization wall designs are completed. Design should be completed in 2017 and construction will be scheduled dependent on other projects in the vicinity.

(Pg 3)

#### **Bradshaw Road Rehabilitation**

This work will improve the shoulders and roadway between McLean Road and Summers Drive followed by applying a cap over the existing concrete panels to improve and stabilize the road surface. Design of the project is scheduled for 2019 and is anticipated to go to construction in 2020.

(Pg 4)

#### Centennial Trail (Big Rock to Clear Lake) – (On Regional TIP)

The County has received \$100,000 from the Transportation Alternatives Program (Fed) for survey and a preliminary design of the trial. This project design a non-motorized path from Big Rock to Clear Lake as part of the connection or portion of the Centennial Trail the currently runs through Snohomish County. Survey was completed in 2016 and the County was awarded \$215,250 in Federal funding to complete the design phase of the project. We will be seeking additional funding for the construction phase through various grant programs as they become available. (Pg 5)

#### **Concrete Sauk Valley Road (Milepost 13.0)**

The Sauk River is eroding land and has encroached on Concrete Sauk Valley Road. Preliminary counter measures were installed in 2013, but the County will need to determine a permanent repair to stabilize the bank and stop the erosion into Concrete Sauk Valley Road. The County issued a Request For Qualifications (RFQ) from consulting firms and will be interviewing. The firm selected will provide Public Works with three alternative repairs and the one selected will provide a 30% design to help seek additional grant funding for construction. (Pg 6)

#### **Cook Road Reconstruction (Intersection I-5 Ramps to Green Road)**

Staff is seeking grant funding to help in the improvement of the Cook Road / Old Hwy 99 intersection to improve traffic flows through the intersection and I-5 ramps. The project limits are from the Cook Road I-5 interstate off ramp to Green Road. Washington State Department of Transportation, Sedro-Woolley, Burlington, and The Skagit Council of Governments are partnering to sponsor a study due to the impacts of the I-5 ramps and the Cook Road/Old Hwy 99 North intersection. This intersection is a chronic issue, and may require additional measures to address the atgrade rail road crossing. The current cost estimate does not reflect the associated cost that could include major interchange reconstruction such as overpass improvements or at-grade railroad crossing improvements for such a project. (Pg 7)

#### Francis Road Section 1, milepost 5.05 to 5.66 – (On Regional TIP)

This project will reconstruct, widen, and address drainage concerns on this section of Francis Road to current standards and improve safety. This section of Francis Road that intersects with State Route 9 has been awarded grant funding through the States Rural Arterial Preservation (RAP) program for \$900,000. In addition, the County was awarded \$250,000 in Federal Surface Transportation Program funding to help with design. Public Works goal is too constructed in 2018 at the same time as the State project on SR 9 and Francis Road. Staff will work with WSDOT to coordinate projects and try to reduce impacts to the public traveling this roadway.

(Pg 11)

#### Francis Road Section 3, milepost 2.75 to 3.75 – (On Regional TIP)

This project will reconstruct, widen and re-align the roadway, and remove a functionally obsolete bridge and re-align the road. We were award Federal Surface Transportation Program funding of \$480,075 to start design and right-of-way acquisition. We will continue to seek funding through CRAB and other viable funding sources.

(Pg 12)

#### Francis Road Section 4, milepost 1.48 to 2.75

This project will reconstruct, widen and re-align the roadway, and widen the existing bridge to current standards. We will seek funding for this section of road through CRAB and other viable funding sources. (Pg 13)

#### Friday Creek Bridge (Old Hwy 99) – (On Regional TIP)

This project has received \$360,000 funding through the Federal Highways Bridge Program to replace/repair the bridge deck and make repairs to the bridge. The design phase will begin in late 2015 and we are anticipating construction to begin in 2018-2019. (Pg 14)

#### **Green Road Rehabilitation**

This work will improve the shoulders, roadway and drainage between Cook Road and Kelleher Road by applying a cap over the existing concrete panels to improve the road surface.

(Pg 15)

#### **Guemes Ferry Trail**

This project was vetted by the Guemes Ferry Trail Committee on Guemes Island. It will include the design and construction of a multi-use path from the Guemes Island Ferry Terminal to the Schoolhouse Park The trail will use Guemes Island Road right-of-way where available to construct the trail. There is currently no Skagit County funding budgeted for the trail at this time. However, the trail committee is collecting donations and is seeking grant funding for the design and construction cost of this trail.

(Pg 18)

#### **Illabot Creek Alluvial Fan Restoration**

This project is a salmon habit project that will restore the historic channels of Illabot Creek by removing levees and constructing two new bridges on Rockport Cascade Road. This project was awarded Salmon Recovery Funding Board funding and Skagit County will be working with the Skagit River System Cooperative to administer the bridge construction portion of this project. Design was started in 2017 and construction is anticipated to begin in 2018.

(Pg 20)

#### Josh Wilson Road Phase 1 – (On Regional TIP)

The County has received \$285,000 in grant funding from the Surface Transportation Program (Fed) for design in 2016 and 2017. In addition, we were awarded \$1,057,552 for construction that is programed for 2019. This project will stabilize and reconstruct the failing road base and will include improvements to the roadway. The project limits are from the intersection of Avon Allen Road to Jensen Lane. (Pg 21)

#### Josh Wilson Road Phase 2

This project will stabilize and reconstruct the failing road base and will include bringing the roadway up to current design standards. The project limits are from SR 11 to Avon Allen Road.

(Pg 22)

#### Josh Wilson Road Phase 3

This project will stabilize and reconstruct the failing road base and will include bringing the roadway up to current design standards. The project limits are from Jensen Lane to Emily Lane.

(Pg 23)

#### Josh Wilson Road Phase 4

This project will stabilize and reconstruct the failing road base and will include bringing the roadway up to current design standards. The project limits are from Higgins Airport Way to Farm To Market Road.

(Pg 24)

#### North Fork Skagit Bridge Replacement (#40037)

A Type, Size, and Location Study was completed in 2011. This bridge connects Fir Island to the west county and is an important route carrying freight and farming traffic. It is also a detour route for I-5 due to emergency closures and overweight and size loads. The bridge is not load restricted at this time, but is a fracture critical bridge and is functionally obsolete. The current estimated replacement cost for this bridge is \$25-Million. We will continue to perform maintenance and repairs on the bridge, while seeking replacement funding.

(Pg 26)

#### North Fruitdale/Kalloch Road Arterial Improvements

This project will seek grant funding to widen and reconstruct Fruitdale Road and Kalloch Road in cooperation with the City of Sedro-Woolley and the business park development on the Northern State Property. (Pg 27)

Peterson Road

This project will seek funding and partners to improve/widen Peterson Road to urban standards from the Bayview Ridge neighborhood to the Higgins Airport Way as the area develops and more services are needed.

(Pg 28)

#### **River Bend Road Improvements**

This project will repair and raise the northern section of River Bend Road along the levee. Staff will work with the local Dike District and seek grant funding to help fund this project.

(Pg 29)

#### Samish River Bridge Repair (Old Highway 99 N.) – (On Regional TIP)

This was awarded grant funding of \$832,000 through the Federal Highways Bridge Program to replace/repair the bridge deck and make repairs to the bridge. It is anticipated the project will be constructed in 2018-2019, dependent of other projects and scheduling. (Pg 31)

#### Sinclair Island Marine Access (# 40160)

This project is to determine viable options for the replacement of the dock facility; staff is currently seeking grant funding for this project. (Pg 33)

#### South Shore Road (Guemes Island)

This project is to continue to explore ways to stabilize and route South Shore Road. (Pg 36)

#### South Skagit Highway (Fish Habitat Improvements, Mill Creek Area)

This project originally studied the feasibility to realign South Skagit Highway to improve fish habitat and reduce bridge maintenance issues at Mill Creek. The study found the cost to be somewhat prohibitive and is now focusing on improving water flows on the existing alignment that may include bridge replacement and culvert improvements. The funding for the study was grant funded by the Salmon Recovery Fund Board (SRFB) and Seattle City Light. They are currently seeking additional funding for construction. (Pg 37)

#### Thomas Creek Bridge (Old Hwy 99 N)

This project will seek funding to replace the Thomas Creek Bridge. This bridge is one of a few remaining timber structure bridges in the County. (Pg 38)

#### **Upper Finney Creek Bridge (Strengthening)**

This project is seeking grant funding to strengthen the Upper Finney Creek Bridge on Finney Creek Road to increase the "Load Capacity" of the bridge that would allow it to accommodate loaded logging trucks or other mining activities that are currently restricted from using it. (Pg 39)

#### SKAGIT RIVER FLOOD CONTROL

#### Skagit River Bridge Modification & Interstate Highway Protection Project – (On Regional TIP)

Skagit County has initiated planning and preliminary engineering on flood risk reduction projects that complement levee improvements in the project area, including outreach, mapping, surveying, design, and engineering. The modification and improvement of the existing system of levees, drainage and transportation systems to reduce the flood risk to these areas, including I-5, SR 20, SR 536, Bennett Road, and others as determined in addition to the BNSF RR. It is anticipated that as design is completed for the projects that construction will begin in 2019. (Pg 34)

#### **OTHER ROAD PROGRAM PROJECTS FOR 2018-2023**

#### HMA (Hot Mix Asphalt) Overlay Project

This program reviews pavement rating data in conjunction with Operations Division input on a yearly basis to determine which asphalt roadways to resurface. The tentative overlay project for 2018 is to overlay a portion of Mclean Road, from Milepost 3.25 (Beaver Marsh Road) to Milepost 5.47 (Mount Vernon City Limits).

(Pg 19)

#### **Emergent Projects**

These are emergency, minor construction, and safety projects. (Pg 8)  $\,$ 

#### **Fish Passage Emergent Projects**

These projects are for emergent projects to improve fish passage  $% \left( Pg \; 10 \right)$  .

#### **Non-Motorized Emergent Projects**

These projects are for emergent non-motorized type project.  $(\mathrm{Pg}\ 25)$ 

#### Safety Improvement Emergent Projects

These projects are for emergent safety projects. (Pg 30)

#### **School Safety Emergent Projects**

These projects are for emergent school safety projects, school zones, school bus stops. (Pg 32)

#### **Slope Stabilization Emergent Projects**

These projects are for emergent slope stabilization projects. (Pg 35)

#### **GUEMES ISLAND FERRY PROJECTS**

#### Guemes Ferry Parking Lot Improvements (Guemes Island)

This project will improve the Guemes Island Ferry Parking lot by grading and paving. Drainage improvements would most likely need to be addressed with the paving. (Pg 17)

#### Guemes Ferry Boat Replacement or Overhaul/Modifications – (On Regional TIP)

To replace the current Guemes Island Ferry or to modify as needed to meet present and future needs of the ferry service. (Pg 40)

#### THESE PROJECTS WILL BE DELETED FROM THE 2018-2023 SIX-YEAR TRANSPORTATION IMPROVEMENT PROGRAM

The following projects or studies were determined to be complete, or scheduled for completion, or are no longer required in 2017

#### Lafayette Road Improvements

This project is being constructed in conjunction with the development of the Raspberry Ridge Housing Project. Skagit County Public Works is administering the design and construction of the road improvements that include widening the road and adding curbs and gutters. This project is scheduled to go to construction in Fall of 2017.

#### Lower Finney Creek Bridge

This project was awarded grant funding through the Federal Bridge Program to replace the deck and make minor repairs. This project was **completed** in August of 2017.

#### **Cascade River Road**

This project will repair a slide on Cascade River Road and is scheduled to start construction in Fall of 2017.

#### South Skagit Highway Milepost 4.0

The river and bank has stabilized and there have been no additional issues of river migration over the last 5 years.



Agency: Skagit Co.

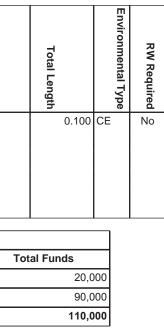
County: Skagit

MPO/RTPO: SCOG N Outside Y Inside Improvement Type Priority Num Utility Codes Total Length A. PIN/Project No. C. Project Title D. Road Name or Number B. STIP ID Functional Class Hearing E. Begin & End Termini F. Project Description No G. Structure ID 07 WA-10727 21 ACTIVE WARNING SIGNS (Install Active Warning Signs) 53540 & 07000 Varies to Varies Project would install Active Warning Signs for Icy Road Conditions on Alger Cain Lake Road and South Skagit Highway.

Funding								
Status	Phase	Phase Start Year (YYYY)	Federal Fund Code	Federal Funds	State Fund Code	State Funds	Local Funds	
S	PE	2018	HSIP	18,000		0	2,000	
S	CN	2019	HSIP	90,000		0	0	
			Totals	108,000		0	2,000	

Expenditure Schedule						
Phase	1st	2nd	3rd		4th	5th & 6th
PE	20,000	0		D	0	0
CN	0	90,000		C	0	0
Totals	20,000	90,000		D	0	0

33,000





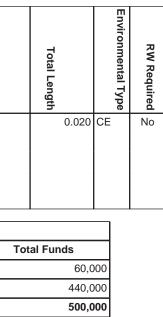
Agency: Skagit Co.

County: Skagit

MPO/RTPO: SCOG Y Inside N Outside Improvement Type Priority Numb Utility Codes **Total Length** A. PIN/Project No. C. Project Title D. Road Name or Number B. STIP ID Functional Class Hearing E. Begin & End Termini F. Project Description No G. Structure ID 07 WA-09548 14 С BAY VIEW-EDISON JOE LEARY SLOUGH BRIDGE (DECK OVERLAY) Bay View Edision Road 5.80 to 5.82 Replace the Bridge Deck 8240900

Funding								
Status	Phase	Phase Start Year (YYYY)	Federal Fund Code	Federal Funds	State Fund Code	State Funds	Local Funds	
Р	PE	2018	FBP	50,000		0	10,000	
Р	CN	2019	FBP	350,000		0	90,000	
			Totals	400,000		0	100,000	

Expenditure Schedule						
Phase	1st	2nd	3rd		4th	5th & 6th
PE	60,000	0		0	0	0
CN	0	440,000		0	0	0
Totals	60,000	440,000		0	0	0





Agency: Skagit Co.

County: Skagit

MPO/RTPO: SCOG

Y Inside


Utility Codes Improvement Type	Resolution No.	Amendment	Adopted	Heari	B. STIP ID G. Structure ID	A. PIN/Project No. C. Project Title D. Road Name or Number E. Begin & End Termini F. Project Description	Priority Number	Functional Class
06					WA-01134	/ T290(001)		07
						BOW HILL ROAD		
						21200		
						0.00 to 0.61		
						Reconstruct sloughing portion of Bow Hill Road from Old Hwy 99 and North Darrk Lane.		
						21200 0.00 to 0.61 Reconstruct sloughing portion of Bow Hill Road from Old Hwy 99 and North Darrk		

N Outside

Funding									
Status	Phase	Phase Start Year (YYYY)	Federal Fund Code	Federal Funds		State Fund Code	State Funds	Local Funds	
S	CN	2019		C	)	CRAB	2,253,745	945,426	
			Totals	C	)		2,253,745	945,426	

Expenditure Schedule						
Phase	1st	2nd	3rd		4th	5th & 6th
CN	0	3,199,171		0		0
Totals	0	3,199,171		0		0







Agency: Skagit Co.


County: Skagit

	RTPO: SCC		Y Inside			N Outside						
Functional Class	Priority Number	A. PIN/Project No. C. Project Title D. Road Name or Number E. Begin & End Termini F. Project Description	B. STIP ID G. Structure ID	Heari	Adopted		Amendment	Resolution No.	Improvement Type	Utility Codes		
09		BRADSHAW ROAD REHABILITATION 44410 0.00 to 3.81 Rehab and Resurface Concrete Roadway - Summers Drive to McLean Road	WA-04190						06			

Funding								
Status	Phase	Phase Start Year (YYYY)	Federal Fund Code	Federal Funds	State Fund Code	State Funds	Local Funds	
Р	PE	2019		0		0	150,000	
Р	CN	2020		0		0	1,500,000	
		-	Totals	0		0	1,650,000	

Expenditure Schedule					
Phase	1st	2nd	3rd	4th	5th & 6th
PE	0	150,000	0	0	0
CN	0	0	1,500,000	0	0
Totals	0	150,000	1,500,000	0	0







Agency: Skagit Co.

County: Skagit

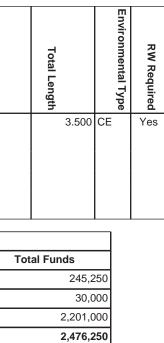
MPO/RTPO: SCOG

Class	Priority Number Functional	A. PIN/Project No. C. Project Title D. Road Name or Number E. Begin & End Termini F. Project Description	B. STIP ID G. Structure ID	Heari	Adopted	Amenament	Resolution No.	Improvement Type	Utility Codes
0	0	/ 2029(049)	WA-06321	12/28/15	12/28/15		R20150405	28	
		CENTENNIAL TRAIL (Big Rock to Clear Lake)							
		Centennial Trail							
		Big Rock to Clear Lake							
		Build a pedestrian/bicycle trail that will link into the Centennail Trail from Big Rock to Clear Lake.							

N Outside

Funding								
Status	Phase	Phase Start Year (YYYY)	Federal Fund Code	Federal Funds	State Fund Code	State Funds	Local Funds	
S	PE	2023	STP(R)	215,250		0	30,000	
S	RW	2018		0		0	30,000	
Р	CN	2023		0	Ped/Bike Program	2,201,000	0	
			Totals	215,250		2,201,000	60,000	

Expenditure Schedule					
Phase	1st	2nd	3rd	4th	5th & 6th
PE	0		0 0	0	245,250
RW	30,000		0 0	0	0
CN	0	(	0 0	0	2,201,000
Totals	30,000		0 0	0	2,446,250





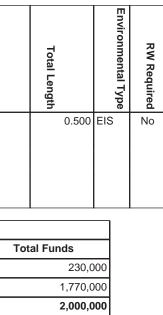
Agency: Skagit Co.

County: Skagit

MPO/RTPO: SCOG Y Inside N Outside Improvement Type Priority Num **Utility Codes** A. PIN/Project No. C. Project Title D. Road Name or Number B. STIP ID Functional Class Hearing E. Begin & End Termini F. Project Description No G. Structure ID 08 WA-03595 44 CONCRETE SAUK VALLEY ROAD STABILIZATION 08000 13 to 13.5 Bank stabilization and culvert along the Sauk River

Funding								
Status	Phase	Phase Start Year (YYYY)	Federal Fund Code	Federal Funds	State Fund Code	State Funds	Local Funds	
S	PE	2018		0		0	230,000	
Р	CN	2020		0	OTHER	1,570,000	200,000	
			Totals	0		1,570,000	430,000	

Expenditure Schedule						
Phase	1st	2nd	31	rd	4th	5th & 6th
PE	230,000	0		0	0	0
CN	0	0		1,760,000	0	0
Totals	\$ 230,000	0		1,760,000	0	0





Agency: Skagit Co.

County: Skagit

MPO/RTPO: SCOG

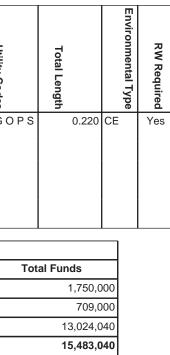
Y Inside

Priority Number	A. PIN/Project No. C. Project Title D. Road Name or Number E. Begin & End Termini F. Project Description		Heari	Adopted		Amendment	Resolution No.	Improvement Type	Utility Codes
		WA-01137						03	C G O T W
	COOK ROAD								
	63000								
	1.75 to 1.97								
	Improve Cook Road from Interstate 5 through Old Hwy 99 N intersection to Green Road in partnership with WSDOT.								
	Priority Number	A. PIN/Project No. C. Project Title D. Road Name or Number E. Begin & End Termini F. Project Description COOK ROAD 63000 1.75 to 1.97 Improve Cook Road from Interstate 5 through Old Hwy 99 N intersection to Green	No. B. STIP ID   A. PIN/Project No. B. STIP ID   C. Project Title D. Road Name or Number   E. Begin & End Termini G. Structure ID   F. Project Description G. Structure ID   WA-01137 COOK ROAD   63000 1.75 to 1.97   Improve Cook Road from Interstate 5 through Old Hwy 99 N intersection to Green	No. B. STIP ID   A. PIN/Project No. C. Project Title   D. Road Name or Number   E. Begin & End Termini   F. Project Description   G. Structure ID   WA-01137   COOK ROAD   63000   1.75 to 1.97   Improve Cook Road from Interstate 5 through Old Hwy 99 N intersection to Green	Tio A. PIN/Project No. C. Project Title D. Road Name or Number E. Begin & End Termini F. Project Description B. STIP ID G. Structure ID   WA-01137   COOK ROAD   63000   1.75 to 1.97   Improve Cook Road from Interstate 5 through Old Hwy 99 N intersection to Green	Triority Number A. PIN/Project No. C. Project Title B. STIP ID   D. Road Name or Number E. Begin & End Termini F. Project Description G. Structure ID   WA-01137 WA-01137   COOK ROAD 63000   1.75 to 1.97 Improve Cook Road from Interstate 5 through Old Hwy 99 N intersection to Green	nife A. PIN/Project No. C. Project Title B. STIP ID   D. Road Name or Number E. Begin & End Termini F. Project Description G. Structure ID   WA-01137 WA-01137	noise A. PIN/Project No. C. Project Title D. Road Name or Number E. Begin & End Termini F. Project Description B. STIP ID G. Structure ID Heating Project A. Mend Adoption   COOK ROAD WA-01137   COOK ROAD   63000   1.75 to 1.97   Improve Cook Road from Interstate 5 through Old Hwy 99 N intersection to Green	Project No. C. Project Title D. Road Name or Number E. Begin & End Termini F. Project Description B. STIP ID G. Structure ID Hearing Annendiment Mode Annendiment Mode Main

N Outside

Funding								
Status	Phase	Phase Start Year (YYYY)	Federal Fund Code	Federal Funds	State Fund Code	State Funds	Local Funds	
Р	PE	2019	STP(R)	1,000,000	OTHER	500,000	250,000	
Р	RW	2020	STP(R)	384,000	OTHER	240,000	85,000	
Р	CN	2022	DEMO	7,074,040	OTHER	4,400,000	1,550,000	
			Totals	8,458,040		5,140,000	1,885,000	

Expenditure Schedule					
Phase	1st	2nd	3rd	4th	5th & 6th
PE	0	1,750,000	0	0	0
RW	0	0	709,000	0	0
CN	0	0	0	0	13,024,040
Totals	0	1,750,000	709,000	0	13,024,040





Agency: Skagit Co.

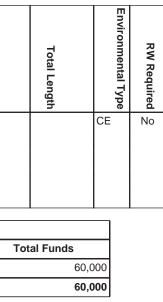
County: Skagit

	RTPO: SCO			N Outsi	ide				
Functional Class	Priority Number	A. PIN/Project No. C. Project Title D. Road Name or Number E. Begin & End Termini F. Project Description	B. STIP ID G. Structure ID	Heari	Adopted	Amendment	Resolution No.	Improvement Type	Utility Codes
00		EMERGENT PROJECTS Various Locations to Safety Improvements, Minor Construction, Emergency Projects, etc.	WA-01144					21	

Funding									
Status	Phase	Phase Start Year (YYYY)	Federal Fund Code	Federal Funds	St	ate Fund Code	State Funds	Local Funds	
S	PE	2018		0				0 60,000	
			Totals	0				0 60.000	

Expenditure Schedule							
Phase	1st	2nd	3	rd		4th	5th & 6th
PE	10,000	10,000		10	0,000	10,000	20,000
Totals	10,000	10,000		10	0,000	10,00	0 20,000







Agency: Skagit Co.

County: Skagit

MPO/RTPO: SCOG

ΥI

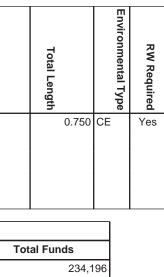
Inside
--------

Functional Class	Priority Number	A. PIN/Project No. C. Project Title D. Road Name or Number E. Begin & End Termini F. Project Description	B. STIP ID G. Structure ID	Heari	Adopted	Amendment	Resolution No.	Improvement Type	Utility Codes
07			WA-10728					01	
		FARM TO MARKET / JOSH WILSON INTERSECTION IMPROVEMENTS							
		31010 & 33000							
		Varies to Varies							
		Improve intersection safety by installing a roundabout.							

Funding								
Status	Phase	Phase Start Year (YYYY)	Federal Fund Code	Federal Funds	State Fund Code	State Funds	Local Funds	Total Funds
Р	PE	2018	HSIP	210,776		0	23,420	234,196
Р	RW	2018	HSIP	27,000		0	3,000	30,000
Р	CN	2019	HSIP	1,927,971		0	0	1,927,971
	•	•	Totals	2,165,747		0	26,420	2,192,167

N Outside

Expenditure Schedule					
Phase	1st	2nd	3rd	4th	5th & 6th
PE	234,196	0	0	0	0
RW	30,000	0	0	0	0
CN	0	1,927,971	0	0	0
Totals	264,196	1,927,971	0	0	0





Agency: Skagit Co.

County: Skagit

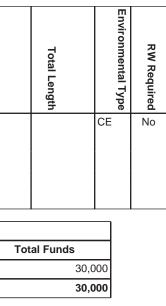
MP	D/RTPO: SCC	G	Y Inside	N Outside							
Functional Class	Priority Number	A. PIN/Project No. C. Project Title D. Road Name or Number E. Begin & End Termini F. Project Description		B. STIP ID G. Structure ID	Heari	Adopted		Amendment	Resolution No.	Improvement Type	Utility Codes
00				WA-01168						44	
		FISH PASSAGE EMERGENT PROJECTS									
		Various Locations									
		to									
		Water conveyance and fish passage.									
-											

Funding									
Status	Phase	Phase Start Year (YYYY)	Federal Fund Code	Federal Funds		State Fund Code	State Funds	Local Funds	
S	PE	2018			0		0	30,000	
	<del>.</del>	•	Totals		0		0	30,000	

\_

Expenditure Schedule			7				
Phase	1st	2nd	3	rd		4th	5th & 6th
PE	5,000	5,000		ť	5,000	5,000	10,000
Totals	5,000	5,000			5,000	5,000	10,000







Agency: Skagit Co.

County: Skagit

MPO/RTPO: SCOG

Y Inside

N Outside

Functional Class	y Numt	A. PIN/Project No. C. Project Title D. Road Name or Number E. Begin & End Termini F. Project Description	B. STIP ID G. Structure ID	Heari	Adopted	Amendment	Resolution No.	Improvement Type	Utility Codes	Total Length	Environmental Type	RW Required
08			WA-01171					03		0.610	CE	Yes
		FRANCIS ROAD Section 1										
		79000										
		5.050 to 5.660										
		Rehiblitate and widen Francis Road to current standards to improve safety and stabalize the road base.										

Funding	nding										
Status	Phase	Phase Start Year (YYYY)	Federal Fund Code	Federal Funds	State Fund Code	State Funds	Local Funds	Total Funds			
S	PE	2021	STP(R)	250,000		0	33,750	283,750			
S	RW	2021		0	CRAB	50,000	40,000	90,000			
Р	CN	2022		0	CRAB	756,700	1,382,235	2,138,935			
	Totals					806,700	1,455,985	2,512,685			

Expenditure Schedule	xpenditure Schedule									
Phase	1st	2nd	3rd	4th	5th & 6th					
PE	250,000	0	0	0	0					
RW	40,000	0	0	0	C					
CN	1,060,000	1,162,685	0	0	0					
Totals	1,350,000	1,162,685	0	0	Ø					



Agency: Skagit Co.

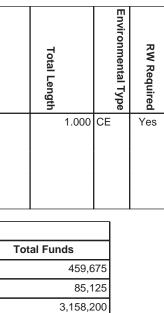
County: Skagit

	RTPO: SCO	-	nside N Outside						
Functional Class	Priority Number	A. PIN/Project No. C. Project Title D. Road Name or Number E. Begin & End Termini F. Project Description	B. STIP ID G. Structure ID	Iution N Iution N Adopt					
08			WA-01192	03					
		FRANCIS ROAD Section 3							
		79000							
		2.75 to 3.75							
		Reconstruct this section of Francis Road. Includes bridge replacement.	40004						

Funding										
Status	Phase	Phase Start Year (YYYY)	Federal Fund Code	Federal Funds	State Fund Code	State Funds	Local Funds			
S	PE	2020	STP(R)	405,000		0	54,675			
S	RW	2021	STP(R)	75,000		0	10,125			
Р	CN	2021	HSIP	3,158,200		0	0			
			Totals	3,638,200		0	64,800	1		

Expenditure Schedule					
Phase	1st	2nd	3rd	4th	5th & 6th
PE	0	0	459,675	0	0
RW	0	0	85,125	0	0
CN	0	0	0	3,152,525	0
Totals	0	0	544,800	3,152,525	0





3,703,000



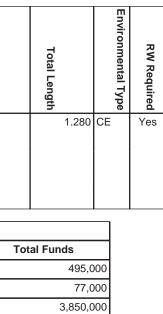
Agency: Skagit Co.

County: Skagit

	RTPO: SCC	-		N Outside			
Functional Class	Priority Number	A. PIN/Project No. C. Project Title D. Road Name or Number E. Begin & End Termini F. Project Description	B. STIP ID G. Structure ID	Amendment Adopted Hearing	Resolution No.	Improvement Type	Utility Codes
08		FRANCIS ROAD Section 4 79000 1.48 to 2.75 Reconstruct this section of Francis Road. Includes bridge widening.	WA-01193 40003			03	

Funding									
Status	Phase	Phase Start Year (YYYY)	Federal Fund Code	Federal Funds		State Fund Code	State Funds	Local Funds	
Р	PE	2021			0	OTHER	450,000	45,000	
Р	RW	2022			0	OTHER	70,000	7,000	
Р	CN	2023			0	OTHER	3,500,000	350,000	
			Totals		0		4,020,000	402,000	

Expenditure Schedule										
Phase	1st	2nd		3rd	4th	5th & 6th				
PE	0	0		0	495,000	0				
RW	0	0		0	0	77,000				
CN	0	0		0	0	3,850,000				
Totals	0	0		0	495,000	3,927,000				



4,422,000



Agency: Skagit Co.

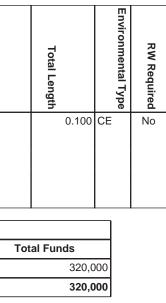
County: Skagit

MPO/	RTPO: SCO	G Y Inside	Y Inside			N Outside							
Functional Class	Priority Number	A. PIN/Project No. C. Project Title D. Road Name or Number E. Begin & End Termini F. Project Description	B. STIP ID G. Structure ID	Hearii	Adopted		Amendment	Resolution No.	Improvement Type	Utility Codes			
07		/ M291(008)	WA-07235						14				
		FRIDAY CREEK BRIDGE REPAIR (OLD HWY 99)											
		6 to 6.1 Replace the the bridge deck and make repairs to the bridge.	08425500										

Funding								
Status	Phase	Phase Start Year (YYYY)	Federal Fund Code	Federal Funds	State Fund Code	State Funds	Local Funds	
S	CN	2018	STP(BR)	320,000		0	0	
			Totals	320.000		0	0	

Expenditure Schedule				7	, 				
Phase	1st	2nd			3rd		4th		5th & 6th
CN	320,000		0			0		0	0
Totals	320,000		0			0		0	0







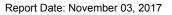
Agency: Skagit Co.


County: Skagit

	RTPO: SCC		Y Inside			N Outside						
Functional Class	Priority Number	A. PIN/Project No. C. Project Title D. Road Name or Number E. Begin & End Termini F. Project Description	B. STIP ID G. Structure ID	Hearing	Adopted		Amendment	Resolution No.	Improvement Type	Utility Codes		
09		GREEN ROAD REHABILITATION 61410 0.000 to 1.215 Rehab and Resurface Concrete Roadway - Kelleher Road to Cook Road	WA-04192						06			

Funding								
Status	Phase	Phase Start Year (YYYY)	Federal Fund Code	Federal Funds	State Fund Code	State Funds	Local Funds	
Р	PE	2019		0		0	50,000	
Р	CN	2020		0		0	450,000	
		-	Totals	0		0	500,000	

Expenditure Schedule						
Phase	1st	2nd	3rd		4th	5th & 6th
PE	50,000	0		0	0	0
CN	0	450,000		0	0	0
Totals	50,000	450,000		0	0	0







Agency: Skagit Co.

County: Skagit

MPO/RTPO: SCOG

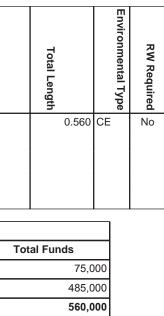
Y Inside

Functional Class	A. PIN/Project No. C. Project Title D. Road Name or Number E. Begin & End Termini F. Project Description	B. STIP ID G. Structure ID	Heari	Adopted	Amendment	Resolution No.	Improvement Type	Utility Codes
07		WA-10726					21	
	GUARDRAIL (Installation / Upgrade Various Locations)							
	07000 & 21200							
	Varies to Varies							
	Install and/or upgrade guardrail on Bow Hill Road and South Skagit Highway.							

N Outside

Funding		-					-	
Status	Phase	Phase Start Year (YYYY)	Federal Fund Code	Federal Funds	State Fund Code	State Funds	Local Funds	
S	PE	2018	HSIP	67,500		0	7,500	
S	CN	2019	HSIP	485,000		0	0	
	÷	•	Totals	552,500		0	7,500	

Expenditure Schedule					
Phase	1st	2nd	3rd	4th	5th & 6th
PE	75,000	0	0	0	0
CN	0	485,000	0	0	0
Totals	75,000	485,000	0	0	0





Agency: Skagit Co.

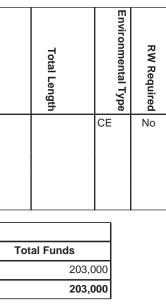
County: Skagit

MPO	/RTPO: SCO	G Y Inside		N Outs	side				
Functional Class	Priority Number	A. PIN/Project No. C. Project Title D. Road Name or Number E. Begin & End Termini F. Project Description	B. STIP ID G. Structure ID	Hearing	Adopted	Amendment	Resolution No.	Improvement Type	Utility Codes
00		GUEMES FERRY PARKING LOT IMPROVEMENTS (Guemes Island) to Grade and pave the Guemes Island Ferry Parking Lot.	WA-08578					44	

Funding				1					
Status	Phase	Phase Start Year (YYYY)	Federal Fund Code	Federal Funds	Sta	te Fund Code	State Funds	Local Funds	
S	CN	2018		0			C	203,000	
			Totals	0			0	203.000	

Expenditure Schedule				7				
Phase	1st	2nd			3rd		4th	5th & 6th
CN	203,000		Ò			0	0	0
Totals	203,000		0			0	0	0







Agency: Skagit Co.

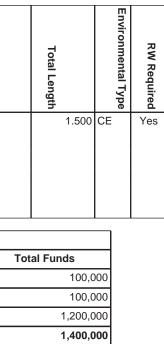
County: Skagit

MPO/RTPO: SCO		Y Inside N Outside										
Priority Number Functional Class	A. PIN/Project No. C. Project Title D. Road Name or Number E. Begin & End Termini F. Project Description	B. STIP ID G. Structure ID	Heari	Adopted		Amendment	Resolution No.	Improvement Type	Utility Codes			
07	GUEMES FERRY TRAIL	WA-09551						28				
	0.00 to 1.50 Design and construct a multi-use trail from the Guemes Island Ferry Landing to the School House Park.											

Funding								
Status	Phase	Phase Start Year (YYYY)	Federal Fund Code	Federal Funds	State Fund Code	State Funds	Local Funds	
Р	PE	2019		0	Ped/Bike Program	100,000	0	
Р	RW	2020	TAP(R)	100,000		0	0	
Р	CN	2021		0	Ped/Bike Program	1,200,000	0	
	-	-	Totals	100,000		1,300,000	0	

Expenditure Schedule						
Phase	1st	2nd		3rd	4th	5th & 6th
PE	100,000		0	0	0	0
RW	0	100	,000,	0	0	0
CN	0		0	1,200,000	0	0
Totals	100,000	10	,000	1,200,000	0	0

Report Date: November 03, 2017






Agency: Skagit Co.

County: Skagit

	RTPO: SCO			N Outs	side				
Functional Class	y Numt	A. PIN/Project No. C. Project Title D. Road Name or Number E. Begin & End Termini F. Project Description	B. STIP ID G. Structure ID	Hearii	Adopted	Amendment	Resolution No.	Improvement Type	Utility Codes
07		HMA OVERLAY PROJECT (2018) McLean Road (#44000) 3.25 to 5.47 Hot Mix Asphalt (HMA) Overlay on various county roads TBD.	WA-07268					05	

Funding									
Status	Phase	Phase Start Year (YYYY)	Federal Fund Code	Federal Funds	State	e Fund Code	State Funds	Local Funds	
S	PE	2018		0			0	60,000	
S	CN	2018		0			0	523,465	
			Totals	0			0	583,465	

Expenditure Schedule						
Phase	1st	2nd	3rd		4th	5th & 6th
PE	60,000	0		0	0	0
CN	523,465	0		0	0	0
Totals	583,465	0		0	0	0





Agency: Skagit Co.

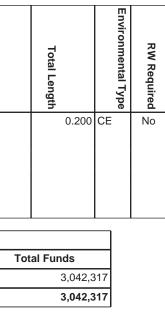
County: Skagit

MPO/	RTPO: SCC	G Y Inside		N Outs	side				
Functional Class	Priority Number	A. PIN/Project No. C. Project Title D. Road Name or Number E. Begin & End Termini F. Project Description	B. STIP ID G. Structure ID	Heari	Adopted	Amendment	Resolution No.	Improvement Type	Utility Codes
08			WA-08549					08	
		ILLABOT CREEK ALLUVIAL FAN RESTORATION							
		08700							
		5.75 to 5.95							
		This project will construct two(2) new bridges on the Rockport Cascade Road to improve fish habitat on Illabot Creek.							
Fundin									

Funding								
Status	Phase	Phase Start Year (YYYY)	Federal Fund Code	Federal Funds	State Fund Code	State Funds	Local Funds	
S	CN	2018		0	OTHER	3,042,317	0	
			Totals	0		3,042,317	0	

Expenditure Schedule	benditure Schedule						
Phase	1st	2nd		3rd		4th	5th & 6th
CN	3,042,317	0			0	0	0
Totals	3,042,317	0			0	0	0







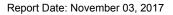
Agency: Skagit Co.

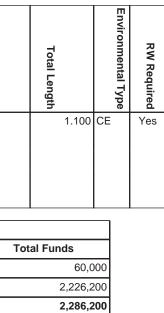
County: Skagit

MPO/RTPO: SCOG N Outside Y Inside Improvement Type Priority Numbe Utility Codes **Total Length** A. PIN/Project No. C. Project Title D. Road Name or Number B. STIP ID Functional Class Hearing E. Begin & End Termini F. Project Description No G. Structure ID 06 WA-06522 03 / 7318(001) JOSH WILSON ROAD Phase 1 33000 1.80 to 2.90 Reconstruct and Stablize Josh Wilson Road to current road standards

Funding											
Status	Phase	Phase Start Year (YYYY)	Federal Fund Code	Federal Funds	State Fund Code	State Funds	Local Funds				
S	RW	2018		0		0	60,000				
S	CN	2019	STP(R)	1,057,552		0	1,168,648				
			Totals	1,057,552		0	1,228,648				

Expenditure Schedule						
Phase	1st	2nd	3rd		4th	5th & 6th
RW	60,000	0		0	0	0
CN	0	1,820,520		0	0	0
Totals	60,000	1,820,520		0	0	0







Agency: Skagit Co.

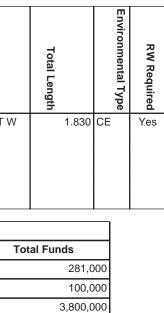
County: Skagit

	RTPO: SCO		Y Inside N Outside		side					
Functional Class	y Numb	A. PIN/Project No. C. Project Title D. Road Name or Number E. Begin & End Termini F. Project Description	B. STIP ID G. Structure ID	Heari	Adopted	Amendment	Resolution No.	Improvement Type	Utility Codes	Total Length
06			WA-07317					04	GPTW	
		JOSH WILSON ROAD Phase 2								
		33000								
		0.00 to 1.83								
		Reconstruction and Stablize to current road standards.								

_									
	Funding								
ſ	Status	Phase	Phase Start Year (YYYY)	Federal Fund Code	Federal Funds	State Fund Code	State Funds	Local Funds	
	Р	PE	2020		0	CRAB	252,900	28,100	
	Р	RW	2021		0	CRAB	90,000	10,000	
ſ	Р	CN	2022		0	CRAB	3,420,000	380,000	
Γ				Totals	0		3,762,900	418,100	

Expenditure Schedule									
Phase	1st	2nd		3rd	4th	5th & 6th			
PE	0	0		281,000	0	0			
RW	0	0		0	100,000	0			
CN	0	0		0	0	3,800,000			
Totals	0	0		281,000	100,000	3,800,000			





4,181,000



Agency: Skagit Co.

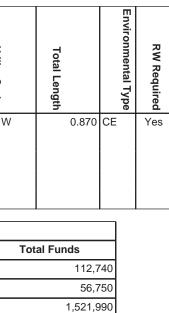
County: Skagit

	MPO/RTPO: SCOG		Y Inside N Outside									
Functional Class	Priority Number	A. PIN/Project No. C. Project Title D. Road Name or Number E. Begin & End Termini F. Project Description	B. STIP ID G. Structure ID	Heari	Adopted		Amendment	Resolution No.	Improvement Type	Utility Codes		
06			WA-07318						04	PTW		
		JOSH WILSON ROAD Phase 3										
		33000										
		2.88 to 3.75										
		Reconstruct and widen to current road standards										

Funding									
Status	Phase	Phase Start Year (YYYY)	Federal Fund Code	Federal Funds	State Fund Code	State Funds	Local Funds		
Р	PE	2022	STP(R)	97,740		0	15,000		
Р	RW	2022	STP(R)	50,000		0	6,750		
Р	CN	2023		0	CRAB	1,369,791	152,199		
			Totals	147,740		1,369,791	173,949		

Expenditure Schedule									
Phase	1st	2nd		3rd	4th	5th & 6th			
PE	0	0		0	0	112,740			
RW	0	0		0	0	56,750			
CN	0	0		0	0	1,521,990			
Totals	0	0		0	0	1,691,480			





1,691,480



Agency: Skagit Co.

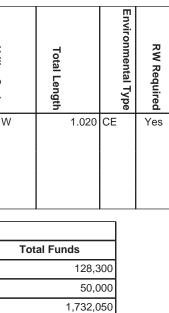
County: Skagit

	RTPO: SCO		N Outside	
Functional Class	y Numb	A. PIN/Project No. C. Project Title D. Road Name or Number E. Begin & End Termini F. Project Description	B. STIP ID G. Structure ID G. Structure ID	Utility Codes
06			WA-07319 04 P	РТW
		JOSH WILSON ROAD Phase 4		
		33000		
		3.85 to 4.87		
		Reconstruct and widen to current road standards.		

Funding										
Status	Phase	Phase Start Year (YYYY)	Federal Fund Code	Federal Funds	State Fund Code	State Funds	Local Funds			
Р	PE	2023		0	CRAB	115,470	12,830			
Р	RW	2023		0	CRAB	45,000	5,000			
Р	CN	2023		0	CRAB	1,558,800	173,250			
			Totals	0		1,719,270	191,080			

Expenditure Schedule								
Phase	1st	2nd		3rd	4th	5th & 6th		
PE	0	0		0	128,300	0		
RW	0	0		0	0	50,000		
CN	0	0		0	0	1,732,050		
Totals	0	0		0	128,300	1,782,050		





1,910,350



Agency: Skagit Co.

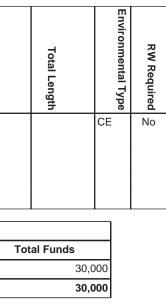
County: Skagit

MPO	RTPO: SCC	G Y Inside		N Outside			
Functional Class	Priority Number	A. PIN/Project No. C. Project Title D. Road Name or Number E. Begin & End Termini F. Project Description	B. STIP ID G. Structure ID	Adopt	Resolution No.	Improvement Type	Utility Codes
00		NON-MOTORIZED EMERGENT PROJECTS	WA-01219			28	
		to Emergent Non-Motorized Project(s)					

Funding							•		
Status	Phase	Phase Start Year (YYYY)	Federal Fund Code	Federal Funds		State Fund Code	State Funds	Local Funds	
S	PE	2018			0		0	30,000	
			Totals		0		0	30,000	

Expenditure Schedule							
Phase	1st	2nd	3rc	d		4th	5th & 6th
PE	5,000	5,000		5,	000	5,00	0 10,000
Totals	5,000	5,000		5,	,000	5,00	0 10,000







Agency: Skagit Co.

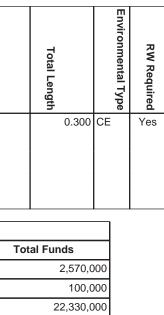
County: Skagit

MPO/	RTPO: SCO	G Y Inside	Inside N Outside								
Functional Class	y Numt	A. PIN/Project No. C. Project Title D. Road Name or Number E. Begin & End Termini F. Project Description	B. STIP ID G. Structure ID	Hearing	Adopted		Amendment	Resolution No.	Improvement Type	Utility Codes	
07		NORTH FORK BRIDGE REPLACEMENT 44010 6.10 to 6.40 Replace the North Fork Bridge over the Skagit River on Best Road	WA-01221 40037						08		

Funding								
Status	Phase	Phase Start Year (YYYY)	Federal Fund Code	Federal Funds	State Fund Code	State Funds	Local Funds	
Р	PE	2022	BR	2,470,000		0	100,000	
Р	RW	2022		0		0	100,000	
Р	CN	2023	BR	17,480,000		0	4,850,000	
			Totals	19,950,000		0	5,050,000	

Expenditure Schedule						
Phase	1st	2nd		3rd	4th	5th & 6th
PE	0		0	0	0	2,570,000
RW	0		0	0	0	100,000
CN	0		0	0	0	22,330,000
Totals	0		0	0	0	25,000,000





25,000,000



Agency: Skagit Co.

County: Skagit

MPO/RTPO: SCOG

Y In:

nside	е	
113100	-	

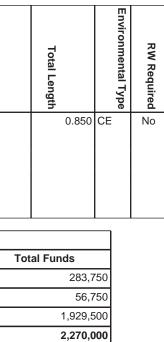
Resolution No.	Utility Codes Improvement Type
1 1	03
	solution No.

N Outside

Funding								
Status	Phase	Phase Start Year (YYYY)	Federal Fund Code	Federal Funds	State Fund Code	State Funds	Local Funds	
Р	PE	2019	Discretionary - STP	250,000		0	33,750	
Р	RW	2019	Discretionary - STP	50,000		0	6,750	
Р	CN	2020	Discretionary - STP	1,700,000		0	229,500	
			Totals	2,000,000		0	270,000	

Expenditure Schedule						
Phase	1st	2	nd	3rd	4th	5th & 6th
PE	0		283,750	0	0	0
RW	0		56,750	0	0	0
CN	0		0	1,929,500	0	0
Totals	0		340,500	1,929,500	0	0

< /





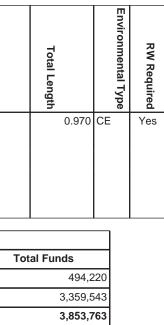
Agency: Skagit Co.

County: Skagit

	RTPO: SCO		Y Inside N Outside						
Functional Class	y Numb	A. PIN/Project No. C. Project Title D. Road Name or Number E. Begin & End Termini F. Project Description	B. STIP ID G. Structure ID	Heari	Adopted	Amendment	Resolution No.	Improvement Type	Utility Codes
16			WA-07256					03	
		PETERSON ROAD							
		32400							
		0.00 to 0.972							
		Widen Peterson from Bayview Developement to Port/Higgins Airport Way to urban standards and provide non-motorized facilities.							

Funding								
Status	Phase	Phase Start Year (YYYY)	Federal Fund Code	Federal Funds	State Fund Code	State Funds	Local Funds	
Р	PE	2019		0	TIB	420,087	74,133	
Р	CN	2020		0	TIB	2,855,612	503,931	
			Totals	0		3,275,699	578,064	

Expenditure Schedule						
Phase	1st	2nd	3rd		4th	5th & 6th
PE	0	494,220		0	0	0
CN	0	0		3,359,543	0	0
Totals	0	494,220		3,359,543	0	0



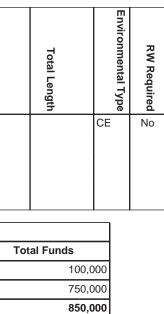


Agency: Skagit Co.

	RTPO: SCC			N Outs	side				
Functional Class	Priority Number	A. PIN/Project No. C. Project Title D. Road Name or Number E. Begin & End Termini F. Project Description	B. STIP ID G. Structure ID	Hearing	Adopted	Amendment	Resolution No.	Improvement Type	Utility Codes
09		RIVER BEND ROAD IMPROVEMENTS to Repair and raise the northern section of River Bend Road along the Levy.	WA-06300					06	

Funding		-						
Status	Phase	Phase Start Year (YYYY)	Federal Fund Code	Federal Funds	State Fund Code	State Funds	Local Funds	
Р	PE	2018	DEMO	100,000		0	0	
Р	CN	2019	DEMO	750,000		0	0	
	•	•	Totals	850,000		0	0	

Expenditure Schedule						
Phase	1st	2nd	3rd		4th	5th & 6th
PE	100,000	0		0	0	0
CN	0	750,000		0	0	0
Totals	100,000	750,000		0	0	0





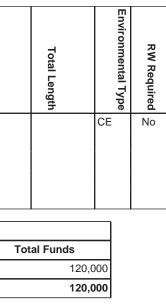
Agency: Skagit Co.

MPO/	RTPO: SCO	G Y Inside		N Outs	side				
Functional Class	Priority Number	A. PIN/Project No. C. Project Title D. Road Name or Number E. Begin & End Termini F. Project Description	B. STIP ID G. Structure ID	Heari	Adopted	Amendment	Resolution No.	Improvement Type	Utility Codes
00			WA-01235					21	
		SAFETY IMPROVEMENT EMERGENT PROJECTS							
		Various Locations							
		to							
		Emergent Safety Projects - PE							

Funding		-				· ·		
Status	Phase	Phase Start Year (YYYY)	Federal Fund Code	Federal Funds	State Fund Code	State Funds	Local Funds	
S	PE	2018		0		0	120,000	
			Totals	0		0	120.000	ı

Expenditure Schedule							
Phase	1st	2nd	3rc	d		4th	5th & 6th
PE	20,000	20,000		20,0	000	20,000	40,000
Totals	20,000	20,000		20,0	000	20,000	40,000







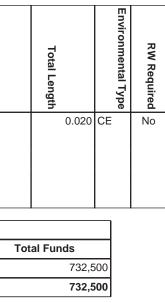
Agency: Skagit Co.

	RTPO: SCO			N Outs	side				
Functional Class	y Numb	A. PIN/Project No. C. Project Title D. Road Name or Number E. Begin & End Termini F. Project Description	B. STIP ID G. Structure ID	Hearing	Adopted	Amendment	Resolution No.	Improvement Type	Utility Codes
07		/ M291(007)	WA-01224					06	
		SAMISH RIVER BRIDGE REPAIR (OLD HWY 99 N)							
		50510							
		4.39 to 4.41							
		Conduct bridge repairs and overlay bridge deck.							

Funding								
Status	Phase	Phase Start Year (YYYY)	Federal Fund Code	Federal Funds	State Fund Code	State Funds	Local Funds	
S	CN	2018	STP(BR)	732,500		0	0	
			Totals	732.500		0	0	

Expenditure Schedule							
Phase	1st	2nd		3rd		4th	5th & 6th
CN	732,500	C			0	0	
Totals	732,500	C			0	0	







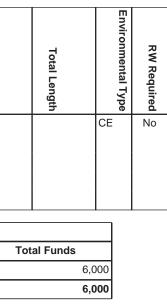
Agency: Skagit Co.

	RTPO: SCO			N Outs	side				
Functional Class	y Numb	A. PIN/Project No. C. Project Title D. Road Name or Number E. Begin & End Termini F. Project Description	B. STIP ID G. Structure ID	Hearing	Adopted	Amendment	Resolution No.	Improvement Type	Utility Codes
00			WA-01237					21	
		SCHOOL SAFETY EMERGENT PROJECTS							
		Various Locations							
		to							
		School Zone, School Bus, Pedestrian Safety projects etc.							

Funding										
Status	Phase	Phase Start Year (YYYY)	Federal Fund Code	Federal Funds		State Fund Code	State Funds		Local Funds	
S	PE	2018						0	6,000	
			Totals		)			0	6.000	1

Expenditure Schedule						
Phase	1st	2nd	3rc		4th	5th & 6th
PE	1,000	1,000		1,000	1,00	2,000
Totals	1,000	1,000		1,000	1,00	2,000







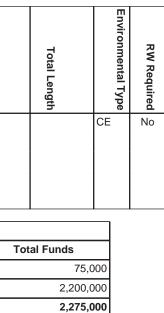
Agency: Skagit Co.

MPO/	RTPO: SCC	)G	Y Inside		N Outs	side				
Functional Class	Priority Number	A. PIN/Project No. C. Project Title D. Road Name or Number E. Begin & End Termini F. Project Description		B. STIP ID G. Structure ID	Hearing	Adopted	Amendment	Resolution No.	Improvement Type	Utility Codes
00		SINCLAIR ISLAND MARINE ACCESS		WA-01246					44	
		Determine Replacement of Dock Facility								

Funding									
Status	Phase	Phase Start Year (YYYY)	Federal Fund Code	Federal Funds		State Fund Code	State Funds	Local Funds	
S	PE	2018			0		0	75,000	
Р	CN	2019			0	OTHER	2,000,000	200,000	
		-	Totals		0		2,000,000	275,000	

Expenditure Schedule					
Phase	1st	2nd	3rd	4th	5th & 6th
PE	75,000	0	0	0	0
CN	0	2,200,000	0	0	0
Totals	75,000	2,200,000	0	0	0







Agency: Skagit Co.

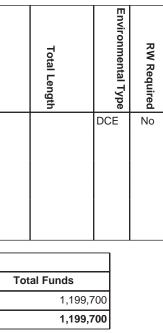
County: Skagit

C. Project Title D. Road Name or Number E. Begin & End Termini	B. STIP ID G. Structure ID	Adopted	Amendment	Resolution No.	Improvement Type
/ 2029(040) SKAGIT RIVER BRIDGE MODIFICATION & I-5 INTERSTATE PROTECTION	WA-01247				03
PROJECT					
na to na					
reduction projects that complement levee improvements in the project area, including					
	A. PIN/Project No. C. Project Title D. Road Name or Number E. Begin & End Termini F. Project Description / 2029(040) SKAGIT RIVER BRIDGE MODIFICATION & I-5 INTERSTATE PROTECTION PROJECT na to na Skagit County staff have initiated planning and preliminary engineering on flood risk reduction projects that complement levee improvements in the project area, including outreach, mapping, surveying, design, and engineering.	C. Project Title D. Road Name or Number E. Begin & End Termini F. Project Description G. Structure ID / 2029(040) WA-01247 SKAGIT RIVER BRIDGE MODIFICATION & I-5 INTERSTATE PROTECTION PROJECT na to na Skagit County staff have initiated planning and preliminary engineering on flood risk reduction projects that complement levee improvements in the project area, including	C. Project Title   D. Road Name or Number     E. Begin & End Termini   F. Project Description     F. Project Description   G. Structure ID     / 2029(040)   WA-01247     SKAGIT RIVER BRIDGE MODIFICATION & I-5 INTERSTATE PROTECTION     PROJECT     na to na     Skagit County staff have initiated planning and preliminary engineering on flood risk reduction projects that complement levee improvements in the project area, including	C. Project Title D. Road Name or Number E. Begin & End Termini F. Project Description G. Structure ID / 2029(040) SKAGIT RIVER BRIDGE MODIFICATION & I-5 INTERSTATE PROTECTION PROJECT na to na Skagit County staff have initiated planning and preliminary engineering on flood risk reduction projects that complement levee improvements in the project area, including	A. PIN/Project No. C. Project Title D. Road Name or Number E. Begin & End Termini F. Project Description G. Structure ID / 2029(040) WA-01247 / 2029(040) WA-01247 SKAGIT RIVER BRIDGE MODIFICATION & I-5 INTERSTATE PROTECTION PROJECT na to na Skagit County staff have initiated planning and preliminary engineering on flood risk reduction projects that complement levee improvements in the project area, including

Funding								
Status	Phase	Phase Start Year (YYYY)	Federal Fund Code	Federal Funds	State Fund Code	State Funds	Local Funds	
S	CN	2019	DEMO	1,199,700		0	0	
			Totals	1,199,700		0	0	

IEV	pendit	uro '	Sch	പ
	penan	นเธ	SUI	eu

Expenditure Schedule	Expenditure Schedule						
Phase	1st	2nd		3rd		4th	5th & 6th
CN	0	699,700			500,000	0	0
Totals	0	699,700			500,000	0	0



Utility Codes



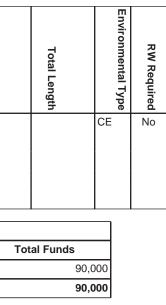
Agency: Skagit Co.

MPO/I	RTPO: SCC	G Y Inside		N Outs	side				
Functional Class	Priority Number	A. PIN/Project No. C. Project Title D. Road Name or Number E. Begin & End Termini F. Project Description	B. STIP ID G. Structure ID	Hearing	Adopted	Amendment	Resolution No.	Improvement Type	Utility Codes
00		SLOPE STABILIZATION - EMERGENT PROJECTS Various Locations various to various Various slope locations	WA-01248					44	
			1				1	1	I
Fundin	q								

Funding											
Status	Phase	Phase Start Year (YYYY)	Federal Fund Code	Federa	Funds		State	Fund Code	State Funds	Local Funds	
S	PE	2018				0			0	90,000	
			Totals			0			0	90,000	

Expenditure Schedule							
Phase	1st	2nd	3rd			4th	5th & 6th
PE	15,000	15,000		15,0	000	15,000	30,000
Totals	15,000	15,000		15,0	000	15,000	30,000







Agency: Skagit Co.

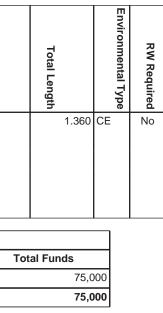
County: Skagit

MPO/RTPO: SCOG Y Inside N Outside Improvement Type Priority Num Utility Codes A. PIN/Project No. C. Project Title D. Road Name or Number B. STIP ID Functional Class Hearing E. Begin & End Termini F. Project Description No G. Structure ID 08 WA-01254 15 SOUTH SHORE ROAD (GUEMES ISLAND) PE 19000 0.20 to 1.56 Preliminary Engineering to relocate/reconstruct due to bluff erosion at numerous locations along the bluff.

Funding								
Status	Phase	Phase Start Year (YYYY)	Federal Fund Code	Federal Funds	State Fund Code	State Funds	Local Funds	
Р	PE	2018		0		0	75,000	
			Totals	0		0	75,000	

Expenditure Schedule						
Phase	1st	2nd	3rd		4th	5th & 6th
PE	75,000	0		0	0	0
Totals	75,000	0		0	0	0







Agency: Skagit Co.

County: Skagit

MPO/RTPO: SCOG

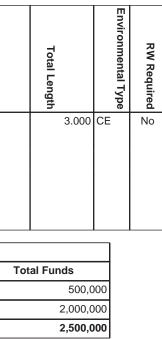
Y Inside

Class	Priority Number	A. PIN/Project No. C. Project Title D. Road Name or Number E. Begin & End Termini F. Project Description	B. STIP ID G. Structure ID	Heari	Adopted	Amendment	Resolution No.	Improvement Type	Utility Codes
0		SOUTH SKAGIT HIGHWAY (Fish Habitat Improvement)	WA-06298					01	
		17.00 to 20.00							
		Study to determine the feasibility to realign South Skagit Highway to improve fish habitat and improve bridge maintenance issues at Mill Creek Bridge. PE/Planning started in 2014 with SRFB funding by Seattle City Light - \$248,200							

N Outside

Funding								
Status	Phase	Phase Start Year (YYYY)	Federal Fund Code	Federal Funds	State Fund Code	State Funds	Local Funds	
Р	RW	2019		0	OTHER	500,000	0	
Р	CN	2021		0	OTHER	2,000,000	0	
			Totals	0		2.500.000	0	

Expenditure Schedule					
Phase	1st	2nd	3rd	4th	5th & 6th
RW	0	500,000	C	0	0
CN	0	0	C	2,500,000	0
Totals	0	500,000	C	2,500,000	0





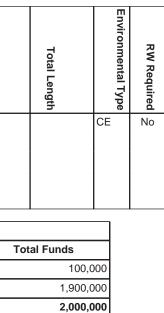
Agency: Skagit Co.

	RTPO: SCO		Y Inside	N Outside					
Functional Class	y Numt	A. PIN/Project No. C. Project Title D. Road Name or Number E. Begin & End Termini F. Project Description	B. STIP I G. Structure I	Heari	Adopted	Amendment	Resolution No.	Improvement Type	Utility Codes
07			WA-0122	5				08	
		THOMAS CREEK BRIDGE (OLD HWY 99 N)							
		50510							
		2.90 to 2.95							
		Replace Thomas Creek Bridge	4011	3					

Funding								
Status	Phase	Phase Start Year (YYYY)	Federal Fund Code	Federal Funds	State Fund Code	State Funds	Local Funds	
Р	PE	2019	BR	90,000		0	10,000	
Р	CN	2020	BR	1,500,000		0	400,000	
		•	Totals	1,590,000		0	410,000	

Expenditure Schedule						
Phase	1st	2nd	3rd		4th	5th & 6th
PE	0	100,000		0	0	0
CN	0	0		1,900,000	0	0
Totals	0	100,000		1,900,000	0	0





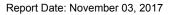



Agency: Skagit Co.

	RTPO: SCC			N Outs	ide				
Functional Class	Priority Number	A. PIN/Project No. C. Project Title D. Road Name or Number E. Begin & End Termini F. Project Description	B. STIP ID G. Structure ID	Heari	Adopted	Amendment	Resolution No.	Improvement Type	Utility Codes
09			WA-08577					13	
		UPPER FINNEY CREEK BRIDGE (Strengthening)							
		06120							
		4.60 to 4.70							
		Strengthen the Bridge to add "Load Capacity".	08050200						

Funding								
Status	Phase	Phase Start Year (YYYY)	Federal Fund Code	Federal Funds	State Fund Code	State Funds	Local Funds	
P	PE	2018	Discretionary - PLH	120,000		0	16,200	
P	CN	2019	Discretionary - PLH	865,000		0	135,000	
		-	Totals	985,000		0	151,200	

Expenditure Schedule						
Phase	1st	2nd	3rd		4th	5th & 6th
PE	136,200	0		0	0	0
CN	0	1,000,000		0	0	0
Totals	136,200	1,000,000		0	0	0







Agency: Skagit Co.

County: Skagit

MPO/	RTPO: SCO	G Y Inside		N Out	side				
Functional Class	y Numb	A. PIN/Project No. C. Project Title D. Road Name or Number E. Begin & End Termini F. Project Description	B. STIP ID G. Structure ID	Heari	Adopted	Amenament	Resolution No.	Improvement Type	Utility Codes
00		GUEMES FERRY BOAT REPLACEMENT OR OVERHAUL/MODIFICATIONS NA NA to NA Replace the current Guemes Island Ferry or overhaul/modify as needed to meet present and future needs of the ferry service.	WA-01265					26	

Funding								
Status	Phase	Phase Start Year (YYYY)	Federal Fund Code	Federal Funds	State Fund Code	State Funds	Local Funds	
S	PE	2018	FBP	798,588		0	1,201,412	
Р	CN	2019	Discretionary	7,000,000	CRAB	10,000,000	1,000,000	
			Totals	7,798,588		10,000,000	2,201,412	

Expenditure Schedule					
Phase	1st	2nd	3rd	4th	5th & 6th
PE	780,000	1,220,000	0	0	0
CN	0	4,420,815	13,579,185	0	0
Totals	780,000	5,640,815	13,579,185	0	0
				-	•

		Federal Funds	State Funds	Local Funds	Total Funds
Gra	nd Totals for Skagit Co.	52,518,817	44,961,422	19,674,049	117,154,288

